Regional Transportation Planning in Northern New Jersey

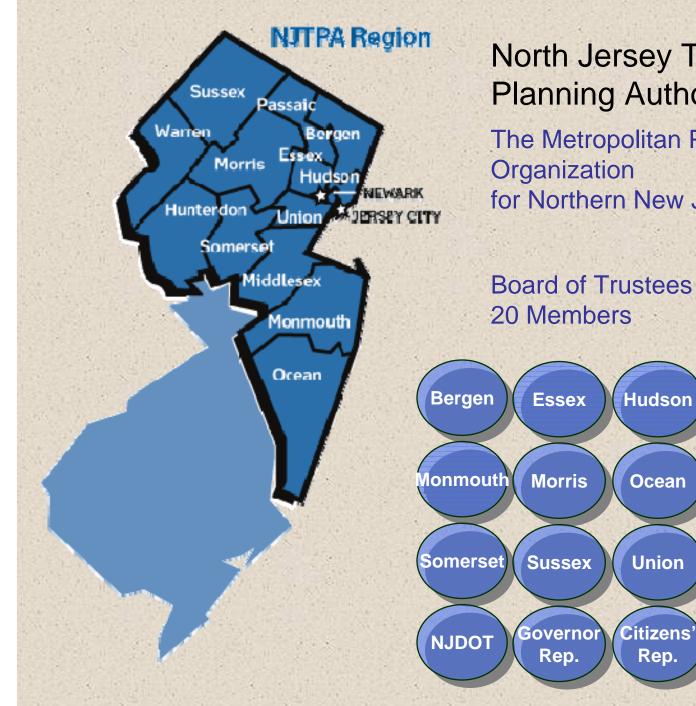
Mary K. Murphy Executive Director NJTPA September 24, 2008



NJTPA Region

> 6.5 million people, or 75% of the New Jersey population

> 3.6 million jobs, 75% of the New Jersey employment base



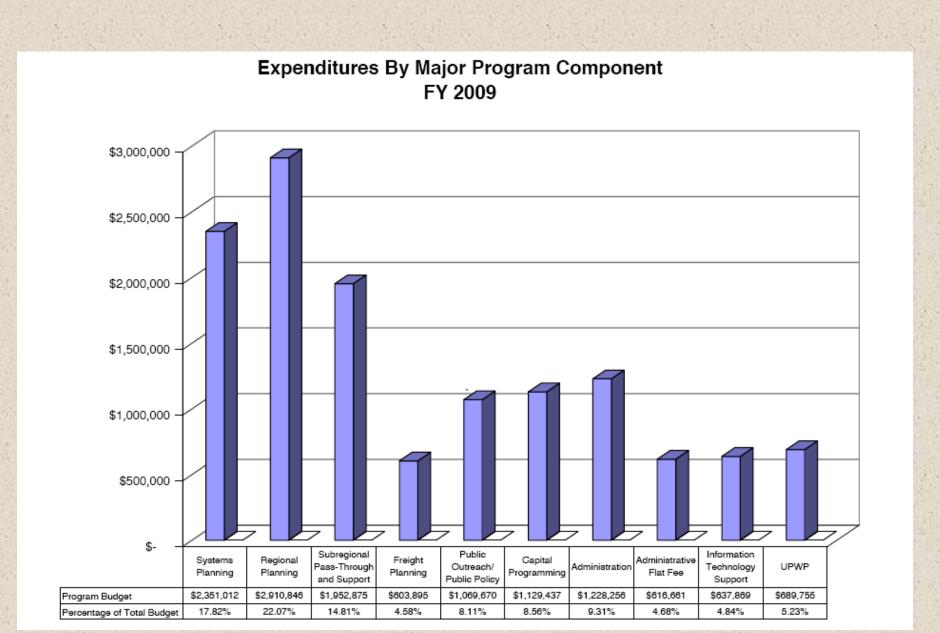
North Jersey Transportation **Planning Authority** The Metropolitan Planning for Northern New Jersey



Updated Regional Transportation Plan

Scheduled for adoption in summer 2009





Alt Annalis I

2030 Regional Transportation Plan

Looking Ahead to 2030

Population Jobs **Residential Density Vehicle-Miles Traveled Transit Ridership Freight Traffic Job Accessibility Traffic Congestion** Median Commute Time **Accidents/Crashes**

16 percent growth 22 percent growth 5 percent decline 25 percent growth Over 100 % growth 100% to 200% growth 17 percent growth 15% to 200% depending on area 2% growth Decline on a per-capita basis



Access & Mobility 2035 New Elements

- Broad regional visioning process
- Scenarios testing
- Examination of driving forces & contingencies



Global Warming

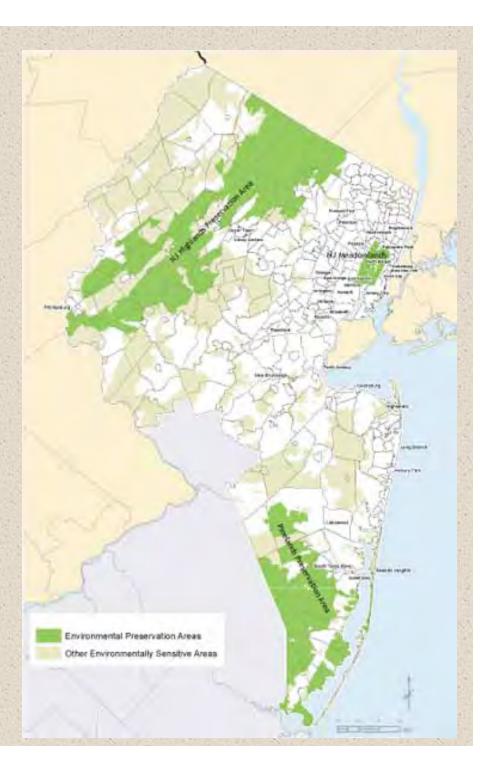
2035 Transportation Symposium







- Highlands
 Preservation Area
- Meadowlands District
- Pinelands
 Preservation Area



Bridges & Aging Infrastructure





• 42 percent of all bridges are 50 years old or greater.

 New Jersey bridges on average 9 years older than the national average

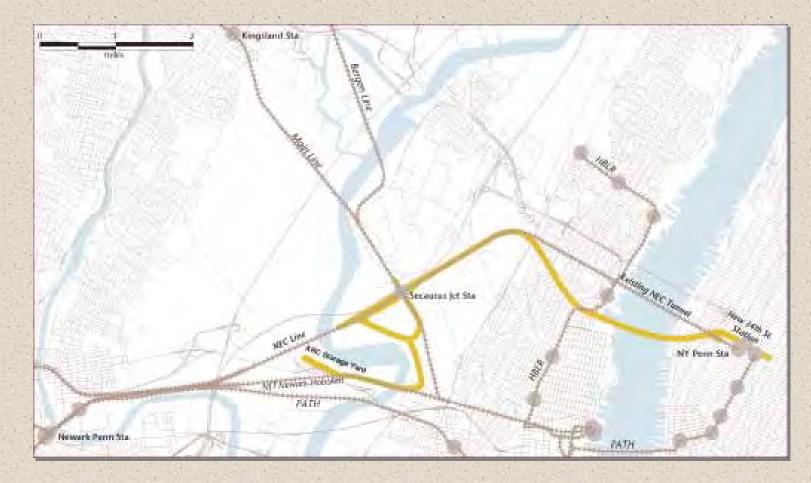


Aging Infrastructure: High Cost Bridges

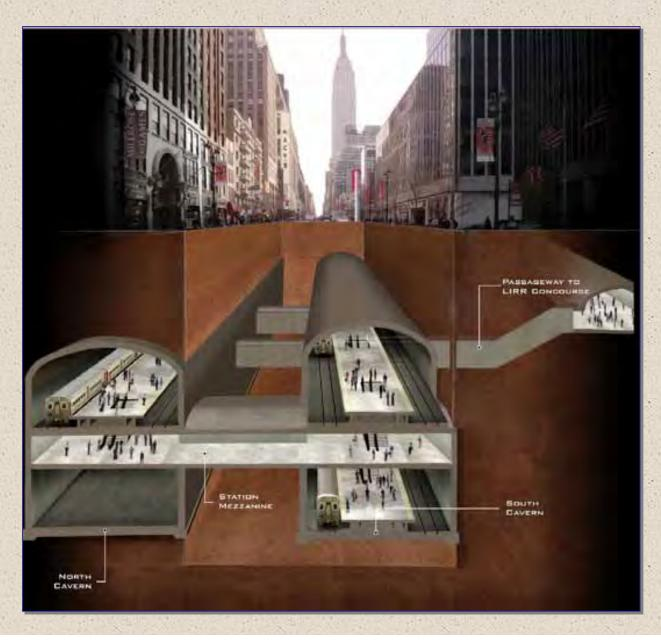
Bridge (County)

Route 3, Bridge over Passaic River (Bergen/Passaic) Route 1&9(T), St. Paul's Avenue Bridge (Hudson) Route 7, Wittpenn Bridge (Hudson) Route 139 Viaduct (Hudson) Route 36, Highlands Bridge (Monmouth) Route 72, Manahawkin Bay (Ocean) Pulaski Skyway, painting (Essex/Hudson) Pulaski Skyway, deck rehab Essex/Hudson Const. Cost \$235 million \$140 million \$370 million \$125 million \$76 million \$83 million \$176 million \$300+ million

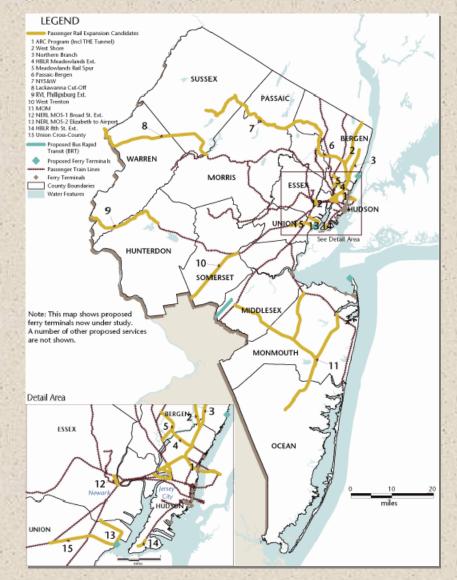
Access to the Region's Core (ARC) Tunnel



New 34th Street Station



Rail Transit Expansion Candidates



Bus Travel in the Region





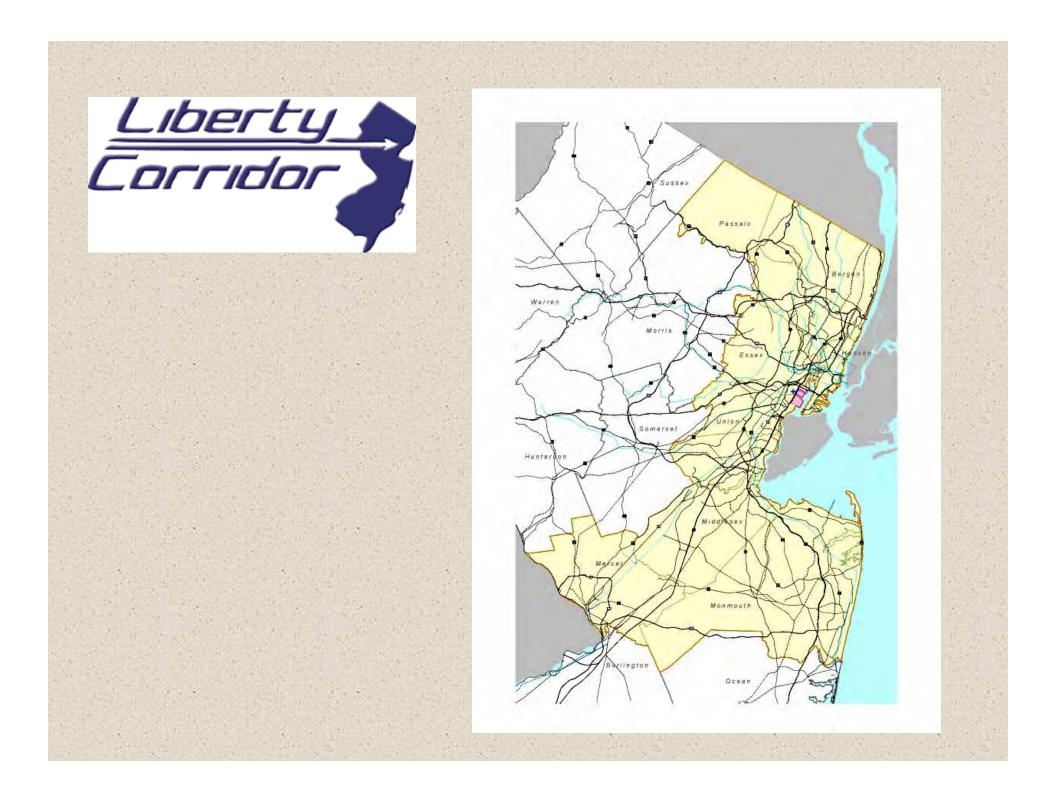




Freight Distribution Hub for the East Coast

 Maritime Port Newark/Elizabeth Air Cargo **Newark International Airport** Freight Rail Eastern terminus of the nation's east-west rail system Truck traffic I-95 is the through route to New York City/New England Warehousing/Distribution Facilities serving multi-state region





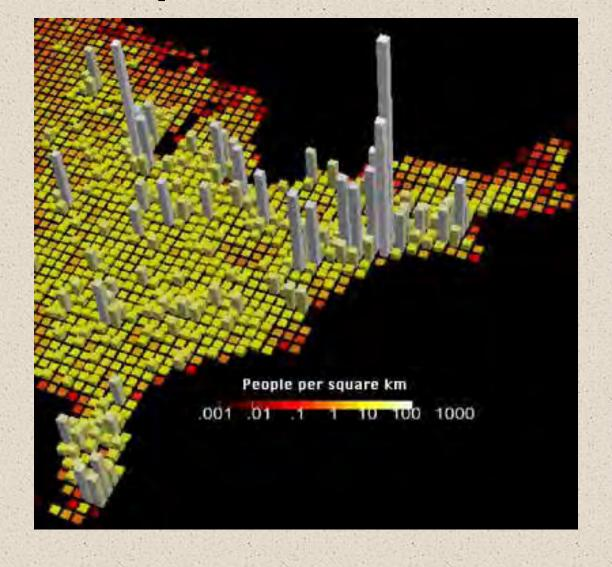
Financing



NJ State Transportation Trust Fund depleted in 2011

Federal Transportation Trust Fund reauthorization in 2009

One of the Nation's Largest Population Centers



Regional Cooperation

